

Overview

- > The challenge
 - Pre 2020
 - That pandemic
 - The digital shift
- > The opportunity
 - Online surveys
 - Experience builder
 - Drone modelling
 - 3D visualization
 - Field maps
 - Mapping portals
 - QR codes
- 1 29th NSW Coastal Conference: 31 May to 2 June 2022




01 The challenge






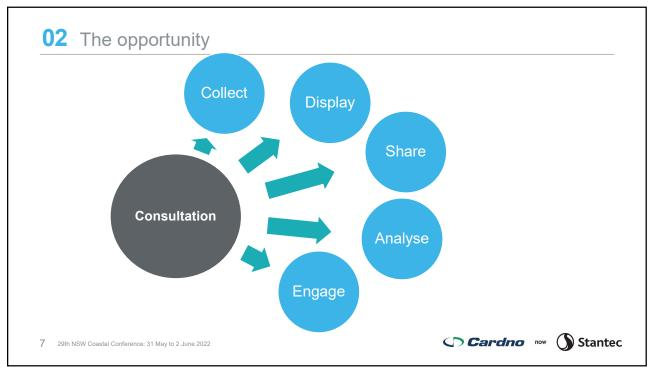








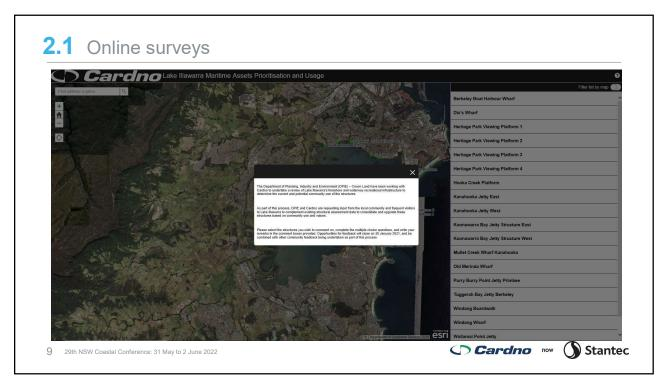


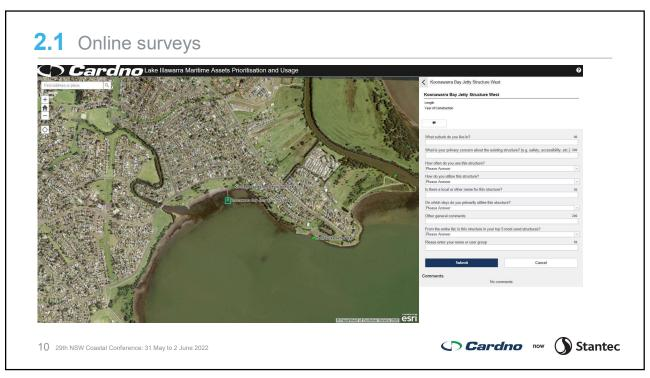


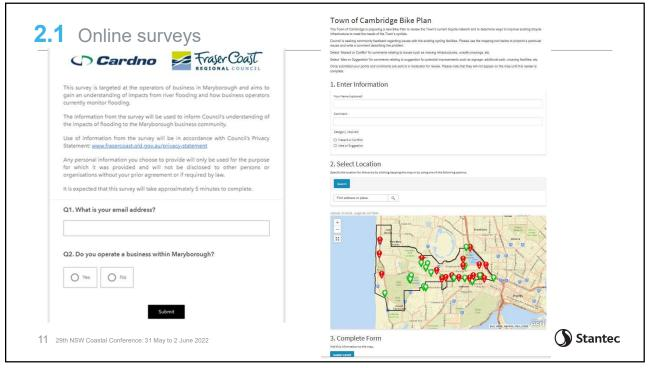
2.1 Online surveys












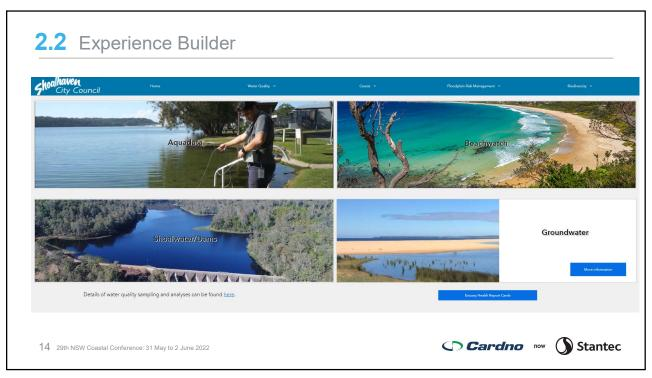
2.2 Experience builder

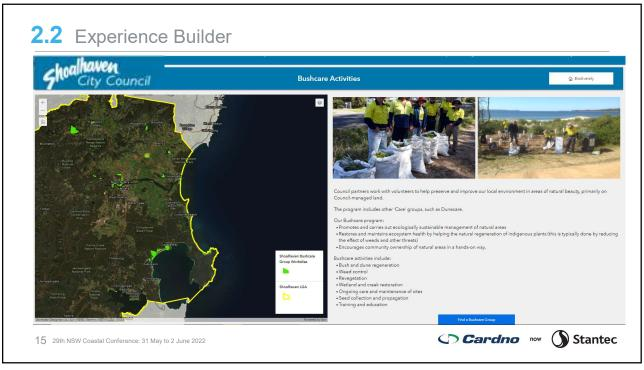




12







2.3 Drone modelling








16

2.3 Drone modelling

- > Photogrammetry modelling for existing conditions
- > https://maps.au.cardno.com/murramarangdepotbeach/App/#%2F



17 29th NSW Coastal Conference: 31 May to 2 June 2022

Cardno now Stantec









